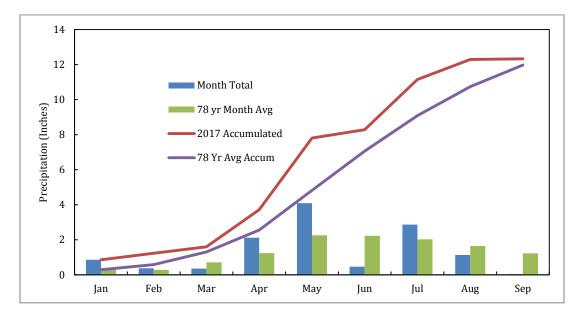
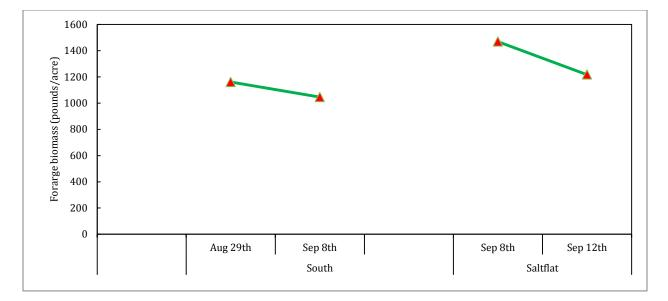
Greeting AGMers,



Precipitation is 0.04" for September and 12.33" year-to-date.

Highlights of Happenings:


- **Cowboys report** steers are fat and happy in Saltflat, in this heat there will usually be some at water of course, but they are traversing the whole pasture from the saltflats to the uplands very well.
- New rotation plans: Last 10 days spent in Ridgeline, I highly suspect they'll make it in Saltflat to the 21-day trigger so they should move to Ridgeline on September 20th.



• Saltflat VOR is 1217.3 pounds/acre or 5.19 cm.



Above: Comparison between a week on the upland.



Above: Comparison between a week on the saltflat.

Desktop Field View: from our office to yours.



For detailed precipitation data, maps, last year's updates, scientist bios, and AGM documents, see our website: <u>AGM</u>. Remember to send your questions, concerns, and ideas my way and I do my best to have them addressed in next week's email.

On behalf of the USDA-ARS-Rangeland Resources & Systems Research Unit, I thank you all for your continued participation in this project.